# THE SUCCESS OF NEW YORK CITY'S 2020 LUCA AND THOUGHTS ON 2030





#### Overview of New York City's 2020 LUCA

# Adjusted\* Number of Addresses Added, Deleted, and Corrected New York City, LUCA 2020

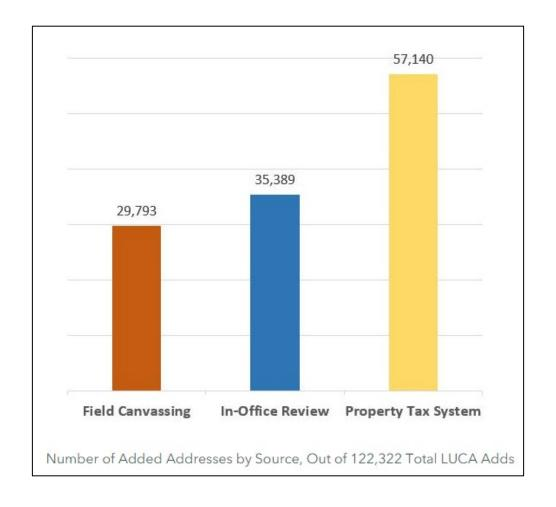
New York City		
Type of Address Update	Number of Records	
Add Missing Address**	122,322	
Correction to Existing Address	58,924	
Delete Incorrect Address	2,932	
Total Number of Address Updates	184,178	

<sup>\*256</sup> of the address updates represented as "Correction" actions above were handled by submitting both a Delete and an Add action for the same address. This was done following the Census Bureau's LUCA guidelines.



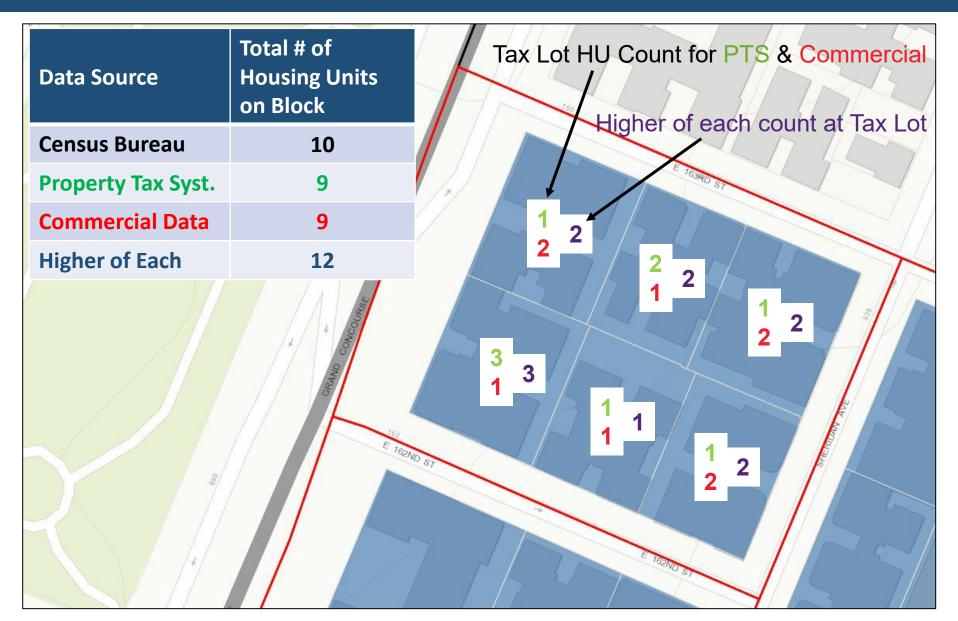
<sup>\*\*114</sup> of the added addresses were Group Quarters, the rest were individual housing units.

#### **Overview of New York City's 2020 LUCA**



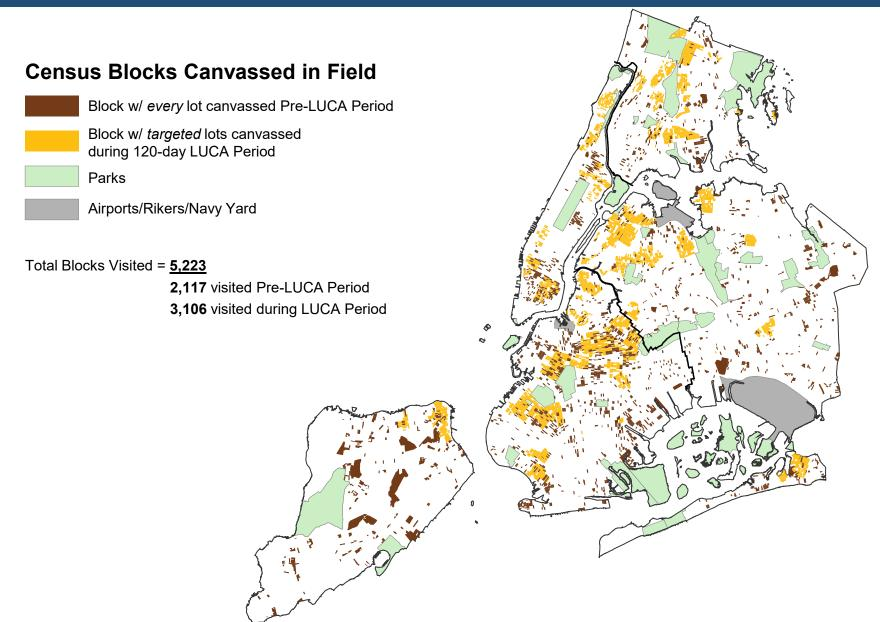


#### Illustration (Hypothetical) of Targeting Based on Hybrid Data Sources





#### Blocks Canvassed in the Field during LUCA 2020 in New York City











**NYC** 

**2010 Census Property Tax System** 

(2010) Housing Unit Count:

145

165

Census = -20?






	NYC_		
	Census Bureau	Property Tax System	
(2010) Housing Unit Count:	145	165	
(2010 thru 2018) New Construction:		+8	
2018 Housing Unit Count – UPDATED:	152	173	Census = -21?



## Field Canvassing Example





### Field Canvassing Example







#### **Field Canvassing Example**



(Image Source: 2018 Google Maps)





	<u>NYC</u>		
	Census Bureau	Property Tax System	NYC Field Canvass
2018 Housing Unit Count:	152	173	195

Census = -43





NYC Expected

Census Bureau LUCA Adds Total for 2020

ACTUAL 2020 Census

Housing Unit Count: 152 + 43 = 195





NYC Expected

Census Bureau LUCA Adds Total for 2020

Housing Unit Count: 152 +43 = 195

191

**ACTUAL** 

**2020 Census** 





	<b>2010 Census</b>	<b>2020 Census</b>	<u>Change</u>	<u>%</u>
Housing Unit Count:	145	191	+46	+32%
Attributable to New Construction?		+8	+6%	
Attributable to LUCA Adds?		+38	+26%	



**Total Population:** 



<b>2010 Census</b>	<b>2020 Census</b>	<u>Change</u>	<u>%</u>
528	663	+135	+26%

Increased Population:

Over 100 people enumerated in 2020 attributable to LUCA?

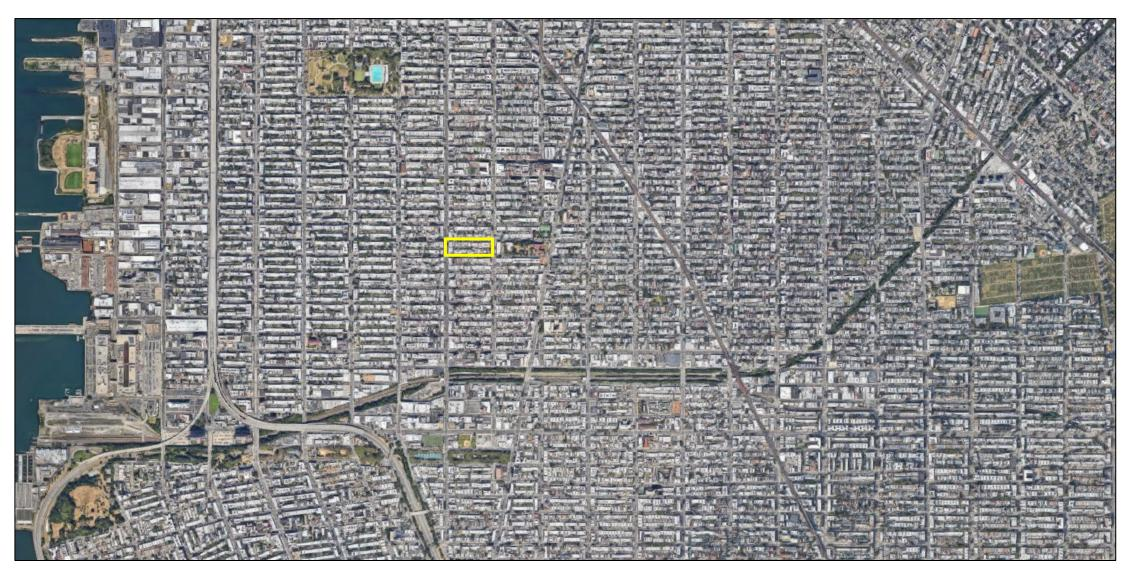











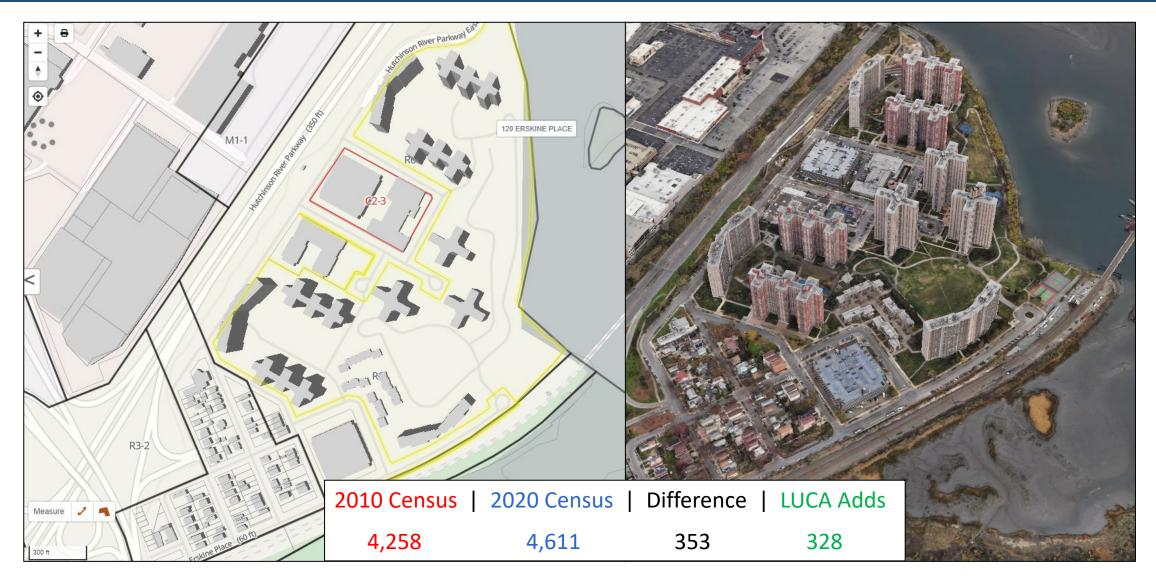




- Used Dept. of Buildings Records,
   Blueprints, Real Estate data, Property Tax
   System data, and Aerial/Street Imagery
- Very little new construction in the area
- All buildings present in MAF, but there were gaps in the number of apartments that should have been present on each floor and in each wing of some buildings
- Added 328 housing units to fill gaps in MAF











#### 2020 Results:

- 353 more housing units enumerated in 2010. (328 may be attributable to LUCA.)
- 1,224 more people enumerated in 2020.









#### **Overview of 2030 LUCA Enhancement Proposals**

- 1. Option for preliminary MAF pull
- 2. Additional data on Address Count Listing Files
- 3. Feedback statistics on the outcome of 2020 LUCA submissions
- 4. Extend LUCA MAF review period from 120 to 180 days
- 5. Give participants ability to flag apartment unit designators as uncertain
- 6. Provide participants with official Census Bureau letter to help with collaborations
- 7. Host/support forum on shared challenges & questions among potential LUCA participants
- 8. Provide additional Census Bureau Geographic Support Staff

